doi: 10.1111/ter.12120

Local high relief at the southern margin of the Andean plateau by 9 Ma: evidence from ignimbritic valley fills and river incision

Carolina Montero-López,¹ Manfred R. Strecker,² Taylor F. Schildgen,² Fernando Hongn,¹ Silvina Guzmán,¹ Bodo Bookhagen² and Masafumi Sudo²

¹Instituto de Bio y Geociencias del NOA (IBIGEO), Universidad Nacional de Salta, CONICET, Salta 4400, Argentina; ²Institut für Erd- und Umweltwissenschaften, Universität Potsdam, Potsdam 14476, Germany

ABSTRACT

A valley-filling ignimbrite re-exposed through subsequent river incision at the southern margin of the Andean (Puna) plateau preserves pristine geological evidence of pre-late Miocene palaeotopography in the north western Argentine Andes. Our new $^{40} \text{Ar}/^{39} \text{Ar}$ dating of the Las Papas Ignimbrites yields a plateau age of 9.24 \pm 0.03 Ma, indicating valley-relief and orographic-barrier conditions comparable to the present-day. A later infill of Plio–Pleistocene coarse conglomerates has been linked to wetter conditions, but resulted in no additional net incision of the Las Papas valley, considering

that the base of the ignimbrite remains unexposed in the valley bottom. Our observations indicate that at least 550 m of local plateau margin relief (and likely >2 km) existed by 9 Ma at the southern Puna margin, which likely aided the efficiency of the orographic barrier to rainfall along the eastern and south eastern flanks of the Puna and causes aridity in the plateau interior.

Terra Nova, 00, 1-7, 2014

Introduction

Unravelling the spatiotemporal patterns in the topographic development of mountain belts is key to understanding how tectonic forcing can influence climate and surface processes, particularly when assessing the role of deep-seated, mantle-driven uplift mechanisms (Allmendinger et al., 1997; Garzione et al., 2006). The implications of such studies are even broader when orographic-barrier evolution is viewed in light of its influence on rainfall and erosion gradients (Bookhagen and Strecker, 2012), speciation patterns (Semaw et al., 2005) or the emplacement of supergene mineral deposits (Hartley and Rice, 2005). The development of steep, deeply dissected flanks of Cenozoic orogenic plateaus and their impacts on climate make plateau margins ideal sites to investigate how surface and deep-seated processes interact in creating and shaping these environments.

Studies attempting to elucidate the surface-uplift history of the Andean (Altiplano-Puna) plateau have

Correspondence: Carolina Montero-López, Instituto de Bio y Geociencias del NOA (IBIGEO), Universidad Nacional de Salta, CONICET, Salta 4400, Argentina. Tel.: +54 387 4318086; e-mail: cmontero@conicet.gov.ar

employed stable isotopes in pedogenic carbonates and hydrated volcanic glass (e.g. Garzione et al., 2006; Pingel et al., 2014; Saylor and Horton, 2014), leaf morphology (e.g. Gregory-Wodzicki et al., 1998), and geomorphic/geological evidence of relief development (e.g. Gubbels et al., 1993; Barke and Lamb, 2006; Hoke et al., 2007; Schildgen et al., 2007; Thouret et al., 2007; Guzmán and Petrinovic, 2010; Jordan et al., 2010). Most of the investigated areas lie along the flanks of the northern Andean plateau (Altiplano), and studies suggest surface uplift of c. 1-3.4 km since the late Miocene (e.g. Gregory-Wodzicki, 2000). Ambiguities remain owing to a lack of well-constrained chronologies, and from the potential for topographically induced changes in climate to influence the stable isotopic (e.g. Ehlers and Poulsen, 2009) or incision (e.g. Lease and Ehlers, 2013) proxy data. Limited information on topographic development exists for the eastern sectors of the plateau, and virtually nothing is known about the elevation history of its southern mar-

Shortening and surface uplift of individual ranges in the present-day Puna plateau and adjacent regions had already occurred by the middle Eocene–Oligocene (e.g. Kraemer et al., 1999; Coutand et al., 2001; Hongn et al., 2007; Nóbile and

Dávila, 2011). These uplifted ranges constituted orographic barriers to north east and east-southeast moisture-laden winds, helping to sustain semiarid to arid conditions in the plateau interior region since that time (e.g. Strecker et al., 2007), while internal drainage conditions could have initiated by 15 Ma (Alonso et al., 1991; Vandervoort et al., 1995). Despite this geological evidence for early topographic and relief development of the Puna plateau, farther north, a recent study suggests that relief within canyon systems did not develop along the eastern margin of the Altiplano plateau in Bolivia until the onset of wetter conditions during the Pliocene (Lease and Ehlers, 2013), implying potentially long delays between surface uplift and river incision.

In this study, we contribute to the efforts to determine the timing of plateau uplift and relief development by constraining the incision and filling history of a deeply incised canyon that drains across the southern margin of the Puna plateau in northwest Argentina (Fig. 1). We present ⁴⁰Ar/³⁹Ar ages from two samples of an ignimbrite in the Las Papas valley, which once covered an erosional palaeotopography and is now being re-incised. These new dates allow us to place a minimum age on the high relief along the

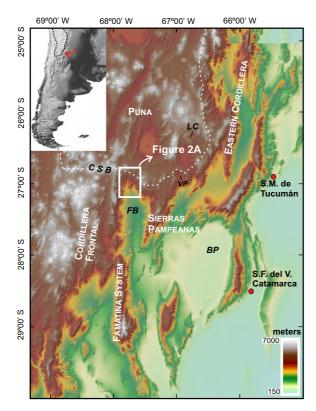


Fig. 1 Digital Elevation Model (DEM) of northwest Argentina showing the location of the Puna plateau. White box shows location of study area. CSB, Cordillera de San Buenaventura; FB, Fiambalá Basin; BP, Bolsón de Pipanaco; VP, Vicuña Pampa; LC, Luingo Caldera.

southern margin of the Puna plateau. Also, even though global cooling and possible changes in surface processes were initiated during the Pliocene, we demonstrate that no additional net incision occurred in the Las Papas valley associated with these changes.

Geological framework

The Andean (Altiplano-Puna) plateau is located between 15° and 27°S latitude (Fig. 1), with a mean elevation of 3.7 km and an areal extent of c. 500,000 km². The Puna (Turner, 1972) constitutes the southern plateau, which is characterized by internally drained Cenozoic sedimentary basins, widespread Cenozoic volcanism, and N–S-oriented basement-cored ranges with peaks >6000 m a.s.l. The Las Papas valley is one of several deeply incised valleys along the southern flanks of the Puna plateau, and drains the E–W-oriented

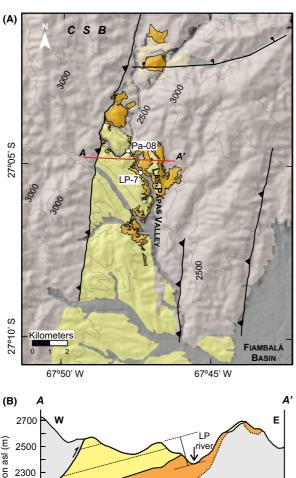
Cordillera de San Buenaventura (Fig. 1). The Las Papas valley has its headwaters atop the Puna at elevations around 4300 m, where it traverses Proterozoic to early Palaeozoic basement rocks and late Miocene-Pliocene volcanic rocks (Montero-López et al., 2010a). Towards the south, the valley exposes the Neogene Las Papas Ignimbrites (Montero-López, 2009) and Quaternary ignimbrites (Cerro Blanco Volcanic Complex, Seggiaro et al., 2006; Montero-López et al., 2010b). Locally, the basement rocks and the Neogene ignimbrites are covered by the Plio-Pleistocene Punaschotter conglomerates (Penck, 1920). This diachronous unit comprises disorganized, poorly sorted boulder conglomerates, which filled valleys and basins throughout the Puna margin (Penck, 1920; Turner, 1973; Bossi et al., 2001; Strecker et al., 2009). U-Pb ages of volcanic ashes intercalated within the Punaschotter of the Fiambalá Basin to the south (Fig. 1) are between 3.05 ± 0.44 Ma and $<3.77 \pm 0.10$ Ma (Carrapa *et al.*, 2008), while ages range from *c.* 1.2–2.9 Ma in other basins (Bossi *et al.*, 2001; Strecker *et al.*, 2009). These strata are in turn unconformably overlain by coarse river-terrace conglomerates. Terraces were sculpted into the underlying bedrock and sedimentary strata, and in places are 1 km higher than the Las Papas valley floor (Schoenbohm and Strecker, 2009).

A series of nearly N–S striking, west-dipping reverse faults associated with open folds has been related to the growth of the ranges comprising the southern Puna margin (Rubiolo et al., 2001), carrying basement rocks over the Las Papas ignimbrites and the Punaschotter conglomerates (Schoenbohm and Strecker, 2009; Montero-López et al., 2010a). Locally, these units are tilted approximately 15° SW in the region of the Las Papas valley.

The Las Papas river drains into the Fiambalá Basin, which is bounded by reverse-faulted ranges (Fig. 1). Deformation and uplift of the Fiambalá Basin's northern ranges, through which the Las Papas valley has incised, is inferred to have started no later than the late Miocene, based on AFT exhumation ages of c. 6 Ma (Carrapa et al., 2006).

Las Papas Ignimbrites and their topographic relationships

Along the Las Papas valley, several pyroclastic units with similar characteristics make for a complex volcanic stratigraphy. In the section studied here, there are at least two different ignimbrites that we refer to as the Las Papas Ignimbrites (Montero-López, 2009). The ignimbrites are exposed only along the central and southern sectors of the valley (Figs 2 and 3), up to 2810 m a.s.l. in the central section of the valley and as low as 2260 m a.s.l. in the southern section, implying at least 550 m of topographic relief at the Puna margin at the time of ignimbrite deposition based on the outcrop pattern (Fig. 3b). To the north of the Las Papas valley, the ignimbrites are not exposed, while to the east of the valley, younger ignimbrites are dated at $7.17 \text{ Ma} (^{40}\text{Ar})^{39}\text{Ar}$ in biotite, Montero-López et al., 2010b).



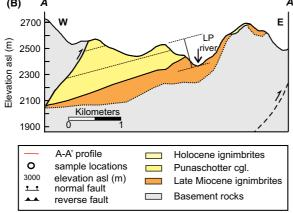


Fig. 2 (A) Geological map of the middle and southern part of the Las Papas valley showing the distribution of the Las Papas Ignimbrites and Punaschotter conglomerates, and sample locations. (B) AA' cross profile illustrates the relationship between the Las Papas Ignimbrites and paleotopography. See the bar tilted 15° to the SW, indicating the (minimum) measured thickness of the Las Papas Ignimbrites.

Despite the incision of the Las Papas river, the base of the lowest ignimbrite is not exposed anywhere along the valley bottom. In the middle part of the river-long profile, the Las Papas Ignimbrites are exposed between elevations of 2300–2350 m at the valley bottom and up to 2700 m on interfluves to the east,

indicating a minimum thickness of 240 m after correcting for the post-depositional SW tilting (Figs 2b and 3). Based on the overall outcrop pattern (Fig. 2a), we conclude that this region records the existence of a southward-directed fluvial system that drained the Puna region, and thus significant plateau margin

(>550 m) and river valley (>240 m) relief at the time of ignimbrite emplacement.

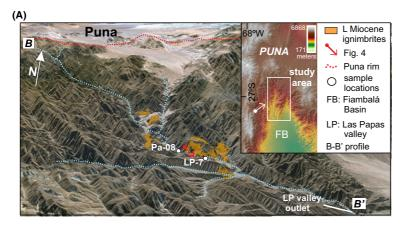
Geochronology

The Las Papas Ignimbrites comprise pink-white to pale-purple coloured, indurated and welded pyroclastic deposits with eutaxitic texture and columnar jointing (Fig. 4) and a mineral association of quartz, plagioclase, K-feldspar, biotite, and zircon. To constrain the age of palaeotopography and relief development within the Las Papas valley, we dated two samples of the Las Papas Ignimbrites using ⁴⁰Ar/³⁹Ar geochronology on biotite separates from pumice by stepwise heating of multi-grain aliquots (6-14 mg of biotite separate). The results show good plateau and inverse isochron ages, with ${}^{40}\text{Ar}/{}^{36}\text{Ar}$ values close to the ${}^{40}\text{Ar}$ atmospheric value, implying no contamination and reinforcing the robustness of our biotite ages. Additional details of sample analysis and summary tables are in the Supporting Information.

The sample collected from the lower section of the ignimbrite profile exposed at the valley bottom (LP-07, 2334 m a.s.l.) provided a plateau age of 9.24 ± 0.03 Ma (Fig. 5a, 6 contiguous steps, 83.7% of total ³⁹Ar released). The normal and inverse isochron ages 9.33 ± 0.09 Ma (Table S1) from the plateau steps agree with the plateau age within uncertainty. The second sample (Pa-08, 2436 m a.s.l.) was taken several metres up-section and yielded a plateau age 8.47 ± 0.04 Ma (Fig. 5b). Although the plateau age adopted here comprises only two contiguous steps (10 and 11) and covers 43.6% of total ³⁹Ar released, it is consistent with the total gas age (8.47 \pm 0.02 Ma) and with normal and inverse also isochron ages from the plateau steps (8.47 \pm 0.09 Ma and 8.46 \pm 0.09 Ma) (Fig. 5b and Table S2). Therefore, we conclude that the plateau age is geologically meaningful.

Discussion and conclusions

When volcanism was active in the southern Puna, pyroclastic flows followed the course of the Las Papas palaeo-valley, and in some cases



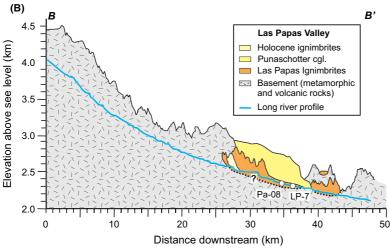


Fig. 3 (A) Three-dimensional perspective view of the outcrop pattern of the late Miocene ignimbrites that filled local paleotopography across the southern Puna plateau margin. (B) Long river profile of the Las Papas River with the sample locations and the units exposed along the valley.



Fig. 4 View of the Las Papas Ignimbrites from the Las Papas River (approximately at the location of the AA' profile of Fig. 2B).

overtopped the interfluves. Subsequently, this palaeo-landscape was re-incised, and rivers draining the Puna margin adjusted to the regional

base level in the Fiambalá Basin to the south. Based on the ages of the ignimbrites and field observations of their valley-filling morphology, we

first deduce that the southern rim of the Puna constituted a topographic high with at least 550 m of relief and an established river network draining the present-day plateau margin before 9.24 ± 0.03 Ma. Second, incision of the Las Papas river through the ignimbrites was at least 240 m and continues to the present-day without having exposed their base, implying that cross-valley relief has not increased since ignimbrite deposition. Finally, because differential uplift of the plateau margin relative to the Fiambalá Basin would have resulted in incision of the Las Papas valley, the lack of exposure of the base of the ignimbrite also argues against significant post-9 Ma differential uplift. Hence, the total local plateau-margin relief of c. 2 km (Fig. 3b) has likely changed little since 9 Ma.

This process of filling and renewed incision was repeated again during the deposition of the Plio-Quaternary Punaschotter conglomerates, which covered the erosional palaeo-topography that had developed within the late Miocene ignimbrites and basement rocks. Although diachronous, these coarse deposits have the unifying characteristic of having partly re-incised or filled palaeo-topography along the southern and eastern Puna margin (Strecker et al., 2009; Pingel et al., 2013), implying that a highelevation, high-relief plateau rim incised by river valleys already existed during the late Miocene. Because incision failed to expose the base of the Las Papas Ignimbrites, we infer that the most important phase of downcutting and relief development of the Las Papas valley reflects pre-late Miocene differential uplift of the Puna margin relative to the Fiambalá Basin, rather than Pliocene climate-driven processes that may have changed the precipitation and runoff regimes, a scenario that has been proposed by Lease and Ehlers (2013) for the more humid Bolivian Andes, but has recently been challenged (Gasparini and Whipple, 2014).

Overall, our observations and data from the Las Papas valley indicate that topographic relief structure similar to that of today existed by late Miocene time along the southern Puna margin. This constraint on past

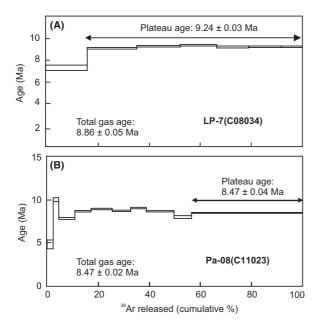


Fig. 5 40 Ar/ 39 Ar step-heating experiment results and plateau ages of Las Papas Ignimbrites. (A) Sample LP-7 (27°04′52.4″S, 67°47′21.4″W); (B) Sample Pa-08 (27°04′11.6″S, 67°47′48.8″W).

relief is in agreement with the ages for palaeotopographic construction reported farther east and north east (i.e. c. 12 Ma, Vicuña Pampa Volcanic Complex, Guzmán et al., 2014; 12.1 Ma, Luingo caldera, Guzmán and Petrinovic, 2010) along the south eastern Puna margin (Fig. 1), and thus represents a phenomenon of regional importance. Moreover, the restriction of the 7 Ma ignimbrites to the north of 27°S latitude implies that a topographic barrier prevented their distribution farther south into the Fiambalá Basin (Montero-López et al., 2010b).

An elevated region coinciding with the present-day margin of the plateau would have constituted an efficient orographic barrier to east-southeasterly derived moisture. Indeed, sedimentary characteristics (Starck and Anzótegui, 2001; Coutand et al., 2006) and stable isotope data (Kleinert and Strecker, 2001) record a change from arid to more humid conditions at c. 9 Ma in the adjacent Angastaco and Santa María basins to the north, while deposits from the plateau interior reflect protracted aridity (Alonso et al., 1991). Taken together, our new observations add to a growing body of evidence that the southeastern Puna margin constituted a

high orographic barrier to moisture during the late Miocene.

The infilling nature of the Las Papas Ignimbrites and the lack of exposure of their base in the modern Las Papas valley imply no additional net incision of the valley since deposition of the ignimbrites, despite subsequent changes in climate and precipitation along the eastern and southern flanks of the Andes (e.g. Vera et al., 2006; Strecker et al., 2007), and also no significant differential uplift of the plateau margin relative to the Fiambalá Basin. Hence, we propose that the plateau margin and valley relief of the southern Puna margin at c. 9 Ma must have been comparable to that of today in the vicinity of the Las Papas valley, and likely also in other parts of the south eastern Puna margin, based on integration of our data with regional palaeoclimatic and sedimentological observations.

Acknowledgements

This work was supported by DAAD (Germany)-Ministerio de Educación (Argentina) grant to C. Montero-López, DFG grant STR373/28-1 to M. Strecker and an Emmy Noether grant (SCHI1241/1-1) to T. Schildgen. We thank M. Cabe-

zas for field assistance. A. Hartley, T. Jordan and an anonymous reviewer are thanked for constructive reviews.

References

Allmendinger, R.W., Jordan, T.E., Kay, S.M. and Isacks, B.L., 1997. The evolution of the Altiplano-Puna Plateau of the Central Andes. *Annu. Rev. Earth Planet. Sci.*, **25**, 139–174.

Alonso, R.N., Jordan, T.E., Tabbut, K.T. and Vandervoort, D.S., 1991. Giant evaporite belts of the Neogene central Andes. *Geology*, **19**, 401–404.

Barke, R. and Lamb, S., 2006. Late Cenozoic uplift of the Eastern Cordillera, Bolivian Andes. *Earth Planet. Sci. Lett.*, **249**, 350–367.

Bookhagen, B. and Strecker, M.R., 2012. Spatiotemporal trends in erosion rates across a pronounced rainfall gradient: Examples from the southern Central Andes. *Earth Planet. Sci. Lett.*, **327**, 97–110.

Bossi, G., Georgieff, S., Gavriloff, I., Ibañez, L. and Muruaga, C., 2001. Cenozoic evolution of the intramontane Santa Maria basin, Pampean ranges, northwestern Argentina. *J. S. Am. Earth Sci.*, **14**, 725–734.

Carrapa, B., Strecker, M.R. and Sobel, E.R., 2006. Cenozoic orogenic growth in the Central Andes: evidence from sedimentary rock provenance and apatite fission track thermochronology in the Fiambalá Basin, southernmost Puna Plateau margin (NW Argentina). Earth Planet. Sci. Lett., 247, 82–100.

Carrapa, B., Hauer, J., Schoenbohm, L., Strecker, M., Schmitt, A., Villanueva, A. and Sosa Gómez, J., 2008. Dynamics of deformation and sedimentation in the Northern Sierras Pampeanas: an integrated study of the Neogene Fiambalá basin, NW Argentina. Geol. Soc. Am. Bull., 120, 1518–1543.

Coutand, I., Cobbold, P., de Urreiztieta, M., Gautier, P., Chauvin, A., Gapais, D., Rossello, E. and López-Gamundi, O., 2001. Style and history Andean deformation, Puna plateau northwestern Argentina. *Tectonics*, **20**, 210–234.

Coutand, I., Carrapa, B., Deeken, A., Schmitt, A., Sobel, E. and Strecker, M., 2006. Propagation of orographic barriers along an active range front: insights from sandstone petrography and detrital apatite fission-track thermochronology in the intramontane Angastaco basin, NW Argentina. *Basin Res.*, 18, 1–26.

Ehlers, T. and Poulsen, C.J., 2009. Influence of Andean uplift on climate and paleoaltimetry estimates. *Earth Planet. Sci. Lett.*, 281, 238–248.

- Garzione, C., Molnar, P., Libarkin, J. and MacFadden, B., 2006. Rapid late Miocene rise of the Bolivian Altiplano: evidence for removal of mantle lithosphere. *Earth Planet. Sci. Lett.*, **241**, 543–556.
- Gasparini, N.M. and Whipple, K.X., 2014. Diagnosing climatic and tectonic controls on topography: Eastern flank of the northern Bolivian Andes. *Lithosphere*, **6**, 230–250.
- Gregory-Wodzicki, K.M., 2000. Uplift history of the Central and Northern Andes: a review. Geol. Soc. Am. Bull., 112, 1095–1105.
- Gregory-Wodzicki, K.M., McIntosh, W.C. and Velasquez, K., 1998. Climatic and tectonic implications of the late Miocene Jakokkota flora, Bolivian Altiplano. J. S. Am. Earth Sci., 11, 533–560.
- Gubbels, T., Isacks, B. and Farrar, E., 1993. High-level surfaces, plateau uplift, and foreland development, Bolivian Central Andes. *Geology*, **21**, 695–698.
- Guzmán, S. and Petrinovic, I., 2010. The Luingo caldera: the South-easternmost collapse caldera in the Altiplano-Puna plateau, NW Argentina. J. Volcanol. Geoth. Res., 194, 174–188.
- Guzmán, S., Petrinovic, I., Martí, J., Montero, C. and Grosse, P., 2014. El Complejo Volcánico Vicuña Pampa, Puna Sur. 19° Congreso Geológico Argentino. Córdoba, Argentina, Actas CD-Rom Abstracts S24-3-05.
- Hartley, A.J. and Rice, C.M., 2005.
 Controls on supergene enrichment of porphyry copper deposits in the Central Andes: a review and discussion. *Miner. Deposita*, 40, 515–525.
- Hoke, G., Isacks, B., Jordan, T., Blanco, N., Tomlinson, A. and Ramezani, J., 2007. Geomorphic evidence for post-10 Ma uplift of the western flank of the Central Andes 18°30'-22°S. *Tectonics*, **26**, TC5021.
- Hongn, F., del Papa, C., Powell, J., Petrinovic, I., Mon, R. and Deraco, V., 2007. Middle Eocene deformation and sedimentation in the Puna-Eastern Cordillera transition (23°-26° S): control by preexisting heterogeneities on the pattern of initial Andean shortening. *Geology*, **35**, 271–274.
- Jordan, T.E., Nester, P.L., Blanco, N., Hoke, G.D., Dávila, F. and Tomlinson, A.J., 2010. Uplift of the Altiplano-Puna plateau: a view from the west. *Tectonics*, 29, TC5007.
- Kleinert, K. and Strecker, M., 2001. Changes in moisture regime and ecology in response to late Cenozoic orographic barriers: the Santa María valley, Argentina. *Geol. Soc. Am. Bull.*, 113, 728–742.

- Kraemer, B., Adelmann, D., Alten, M., Schnurr, W. and Erpenstein, K., 1999. Incorporation of the Paleogene foreland into the Argentine Puna plateau: the Salar de Antofalla area, Southern Central Andes. *J. S. Am. Earth Sci.*, 12, 157–182.
- Lease, R.O. and Ehlers, T., 2013. Incision into the Eastern Andean Plateau during Pliocene cooling. Science, 341, 774–776.
- Montero-López, M.C. 2009. Estructura y magmatismo neógeno-cuaternarios en la sierra de San Buenaventura (Catamarca): su vinculación con la terminación austral de la Puna. Unpubl. Doctoral thesis, National University of Salta, Salta, Argentina. 255 p.
- Montero-López, M.C., Hongn, F., Marrett, R., Seggiaro, R., Strecker, M.R. and Sudo, M., 2010a. Late Miocene-Pliocene onset of N-S extension along the southern margin of the Central Andean Puna plateau from magmatic, geochronological and structural evidences. *Tectonophysics*, 494, 48–63.
- Montero-López, M.C., Hongn, F., Brod, J.A., Seggiaro, R., Marrett, R. and Sudo, M., 2010b. Magmatismo ácido del Mioceno Superior-Cuaternario en el área de Cerro Blanco-La Hoyada, Puna Sur. Rev. Asoc. Geol. Argentina, 67, 329–348.
- Nóbile, J. and Dávila, F.M., 2011. Uplift history of Northern Sierras Pampeanas broken foreland, Argentina: A preliminary river profile approach. 18° Congreso Geológico Argentin, Neuquén, Argentina. Actas CD-Rom Abstracts.
- Penck, W., 1920. Der Südrand der Puna de Atacama. Leipzig, Nigar, Akademie Der Wissenschaften, 37, 420.
- Pingel, H., Strecker, M.R., Alonso, R. and Schmitt, A.K., 2013. Neotectonic basin and landscape evolution in the Eastern Cordillera of NW Argentina, Humahuaca basin (~24°S). *Basin Res.*, 25, 1–20
- Pingel, H., Alonso, R., Mulch, A., Rohrmann, A., Sudo, M. and Strecker, M.R., 2014. Pliocene orographic barrier uplift in the Southern Central Andes. *Geology*, **42**, 691–694.
- Rubiolo, D., Seggiaro, R. and Hongn, F., 2001. Hoja Geológica 2769-IV Fiambalá, provincias de Catamarca y La Rioja. Boletín 361. Preliminary version. Programa Nacional de Cartas Geológicas. 1:250.000. SEGEMAR.
- Saylor, J.E. and Horton, B.K., 2014. Nonuniform surface uplift of the Andean plateau revealed by deuterium isotopes in Miocene volcanic glass from southern Peru. *Earth Planet. Sci. Lett.*, 387, 120–131.

- Schildgen, T.F., Hodges, K.V., Whipple, K.X., Reiners, P.W. and Pringle, M., 2007. Uplift of the western margin of the Andean plateau revealed from canyon incision history, southern Peru. *Geology*, **35**, 523–526.
- Schoenbohm, L. and Strecker, M.R., 2009. Normal faulting along the southern margin of the Puna Plateau, Northwest Argentina. *Tectonics*, **28**, TC5008.
- Seggiaro, R., Hongn, F., Folguera, A.
 and Clavero, J., 2006. Hoja Geológica
 2769 II. Paso de San Francisco.
 Boletín 294. Programa Nacional de
 Cartas Geológicas. 1:250.000.
 SEGEMAR
- Semaw, S., Simpson, S.W., Quade, J., Renne, P.R., Butler, R.F., McIntosh, W.C., Levin, N., Domínguez-Rodrigo, M. and Rogers, M.J., 2005. Early Pliocene hominids from Gona, Ethiopia. *Nature*, **433**, 301–305.
- Starck, D. and Anzótegui, L.M., 2001. The late Miocene climatic change persistence of a climate signal through the orogenic stratigraphic record in northwestern Argentina. *J. S. Am. Earth Sci.*, **14**, 763–774.
- Strecker, M.R., Alonso, R.N., Bookhagen, B., Carrapa, B., Hilley, G.E., Sobel, E.R. and Trauth, M.H., 2007. Tectonics and climate of the Southern Central Andes. *Annu. Rev. Earth Planet. Sci.*, **35**, 747–787.
- Strecker, M.R., Alonso, R.N., Bookhagen, B., Carrapa, B., Coutand, I., Hain, M.P., Hilley, G.E., Mortimer, E., Schoenbohm, L. and Sobel, E.R., 2009. Does the topographic distribution of the central Andean Puna Plateau result from climatic or geodynamic processes? *Geology*, 37, 643–646.
- Thouret, J.-C., Wörner, G., Gunnell, Y., Singer, B., Zhang, X. and Souriot, T., 2007. Geochronologic and stratigraphic constraints on canyon incision and Miocene uplift of the central Andes in Peru. *Earth Planet. Sci. Lett.*, **263**, 151–166.
- Turner, J.C., 1972. Puna. In: *Primer Simposio de Geología Regional Argentina* (A. Leanza, ed), pp. 91–116. Academia Nacional de Ciencias, Córdoba.
- Turner, J.C., 1973. Hoja geológica 11d, Laguna Blanca. Servicio Geológico Nacional Boletín 142.
- Vandervoort, D.S., Jordan, T.E., Zeitler, P.K. and Alonso, R.N., 1995. Chronology of internal drainage development and uplift, southern Puna plateau, Argentina Central Andes. *Geology*, **23**, 145–148.
- Vera, C., Higgins, W., Amador, J., Ambrizzi, T. and Garreaud, R., 2006. A unified view of the American

monsoon systems. *J. Clim.*, **19**, 4977–5000.

Received 25 June 2014; revised version accepted 13 August 2014

Data S1. Sample analysis. Table S1. Summary table of ⁴⁰Ar/³⁹Ar step-heating analysis of sample LP-7.

Supporting Information

Additional Supporting Information may be found in the online version of this article: